

Key Site Boundary Visualisation Location (VL) Direction of View (53.5°)



Loch Kemp Storage EIA Report

Figure V3a-2a VL2 - The upper Great Glen Way in the vicinity of Alltsigh - Location Plan Drawn by: CG Date: 06/11/2023

 Drawn by:
 CG
 Date:
 06/1

 Drawing:120019-D-EIA-V3a-2a-1.0.0
 0
 0
 0
 0



Loch Kemp Storage



Visualisation Location 2: The upper Great Glen Way in the vicinity of Alltsigh - Baseline Photograph Figure: V3a-2b

OS reference: Ground level: Direction of view: Distance to scheme:


246133 E 820352 N 339m AOD 179° 3.3 km

Camera: Lens: Camera height: Date and time:

Sony ILCE -9 50mm (FE 50mm f/1.8) 1.5m AGL 20/04/2023 17:39

Horizontal field of view: Paper size: Principal distance: Correct printed image size:

Drawing No. - 120019-D-EIA-V3a-2b



Loch Kemp Storage

A STATERA COMPANY

53.5° (planar projection) 841 x 297 mm (half A1) 812.5 mm 820 x 260 mm

Date - 07/11/23



Figure: V3a-2c Visualisation Location 2: The upper Great Glen Way in the vicinity of Alltsigh - Wireline

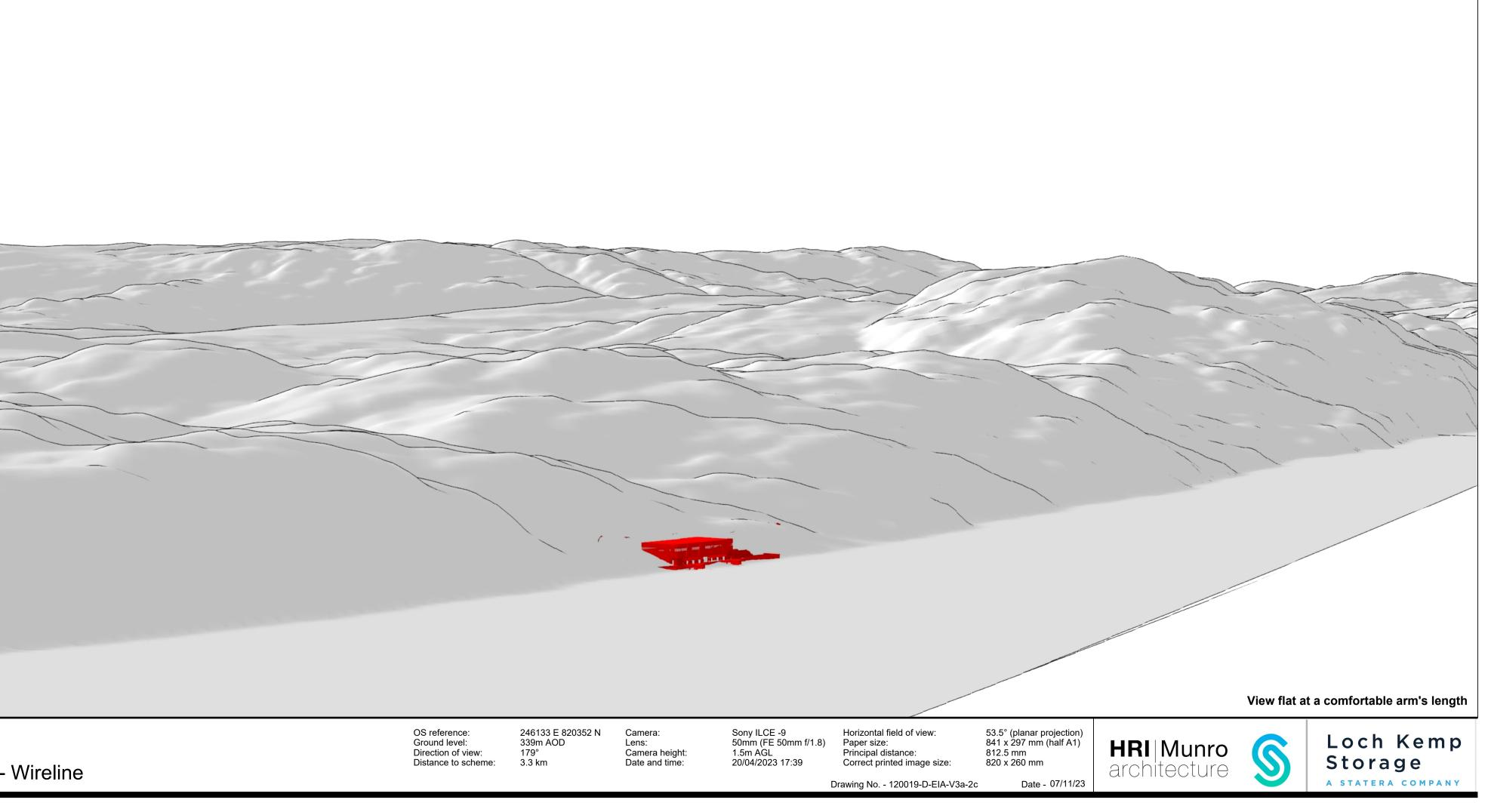




Figure: V3a-2d Visualisation Location 2: The upper Great Glen Way in the vicinity of Alltsigh - Photomontage - Year 1 of construction


OS reference:246133 E 820352 NGround level:339m AODDirection of view:179°Distance to scheme:3.3 km

Camera: Lens: Camera height: Date and time:

Sony ILCE -9 50mm (FE 50mm f/1.8) 1.5m AGL 20/04/2023 17:39

Horizontal field of view: Paper size: Principal distance: Correct printed image size:

Drawing No. - 120019-D-EIA-V3a-2d



53.5° (planar projection) 841 x 297 mm (half A1) 812.5 mm 820 x 260 mm

Date - 07/11/23





Loch Kemp Storage A STATERA COMPANY



Figure: V3a-2e Visualisation Location 2: The upper Great Glen Way in the vicinity of Alltsigh - Photomontage - Year 3 of construction


OS reference:246133 E 820352 NGround level:339m AODDirection of view:179°Distance to scheme:3.3 km

Camera: Lens: Camera height: Date and time:

Sony ILCE -9 50mm (FE 50mm f/1.8) 1.5m AGL 20/04/2023 17:39

Horizontal field of view: Paper size: Principal distance: Correct printed image size:

Drawing No. - 120019-D-EIA-V3a-2e



53.5° (planar projection) 841 x 297 mm (half A1) 812.5 mm 820 x 260 mm

Date - 07/11/23

HRI | Munro architecture



Loch Kemp Storage A STATERA COMPANY



Figure: V3a-2f Visualisation Location 2: The upper Great Glen Way in the vicinity of Alltsigh - Photomontage - Year 1 post completion

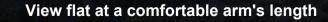
OS reference:246133 E 820352 NGround level:339m AODDirection of view:179°Distance to scheme:3.3 km

Camera: Lens: Camera height: Date and time:

Sony ILCE -9 50mm (FE 50mm f/1.8) 1.5m AGL 20/04/2023 17:39

Horizontal field of view: Paper size: Principal distance: Correct printed image size:

Drawing No. - 120019-D-EIA-V3a-2f



Loch Kemp Storage

A STATERA COMPANY

53.5° (planar projection) 841 x 297 mm (half A1) 812.5 mm 820 x 260 mm

Date - 07/11/23





Figure: V3a-2g Visualisation Location 2: The upper Great Glen Way in the vicinity of Alltsigh - Photomontage - Year 10 post completion

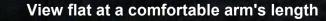
OS reference:246133 E 820352 NGround level:339m AODDirection of view:179°Distance to scheme:3.3 km

Camera: Lens: Camera height: Date and time:

Sony ILCE -9 50mm (FE 50mm f/1.8) 1.5m AGL 20/04/2023 17:39

Horizontal field of view: Paper size: Principal distance: Correct printed image size:

Drawing No. - 120019-D-EIA-V3a-2g



53.5° (planar projection) 841 x 297 mm (half A1) 812.5 mm 820 x 260 mm

Date - 07/11/23





Loch Kemp Storage A STATERA COMPANY