

Key Site Boundary Visualisation Location (VL) Direction of View (53.5°)



Loch Kemp Storage EIA Report

Figure V3a-4a VL4 - Summit by Suidhe Viewpoint off the B862

Loch Kemp

A STATERA COMPANY

Storage

 Drawn by:
 CG
 Date:
 16/11/2023

 Drawing:120019-D-EIA-V3a-4a-1.0.0





Loch Kemp Storage Figure V3a-4b - Visualisation Location 4: Summit by Suidhe Viewpoint off the B862 - Baseline Photograph

OS reference: Ground level: Direction of view: Distance to proposed Scheme:

244257 E 810363 N Camera: 448.4 m AOD 35° 5.48 km

Lens: Camera height: Date and time:

Sony ILCE-9 50mm (FE 50mm f/1.8) 1.5m AGL 26/02/2023 10:27

Horizontal field of view: Principal distance: Paper size: Correct printed image size:





Loch Kemp Storage

53.5° (planar projection) 812.5 mm 841 x 297 mm (half A1) 820 x 260 mm

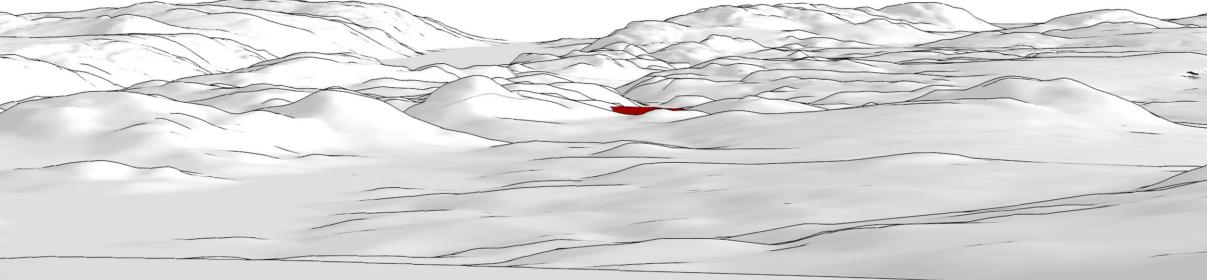
asr

Drawing No. - 120019-D-EIA-V3A-4B-1.0.0 Date - 06.11.2023

Wireline		

Loch Kemp Storage

Figure V3a-4c - Visualisation Location 4: Summit by Suidhe Viewpoint off the B862 - Wirelin



	OS reference: Ground level:	244257 E 810363 N 448.4 m AOD	Horizontal fiel Principal dista
ine	Direction of view: Distance to proposed	35°	Paper size: Correct printe
	Scheme:	5.48 km	

View flat at a comfortable arm's length

ield of view: 53.5° (planar projection) stance: 812.5 mm 841 x 297 mm (half A1) ted image size: 820 x 260 mm

Drawing No. - 120019-D-EIA-V3A-4C-1.0.0 Date - 06.11.2023

asr





Loch Kemp Storage Figure V3a-4d - Visualisation Location 4: Summit by Suidhe Viewpoint off the B862 - Photomontage - Year 1 of construction

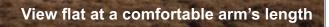
OS reference: Ground level: Direction of view: Distance to proposed Scheme:

244257 E 810363 N Camera: 448.4 m AOD 35° 5.48 km

Lens: Camera height: Date and time:

Sony ILCE-9 50mm (FE 50mm f/1.8) 1.5m AGL 26/02/2023 10:27

Horizontal field of view: Principal distance: Paper size: Correct printed image size:





Loch Kemp Storage

53.5° (planar projection) 812.5 mm 841 x 297 mm (half A1) 820 x 260 mm

asr

Drawing No. - 120019-D-EIA-V3A-4D-1.0.0 Date - 06.11.2023



Loch Kemp Storage Figure V3a-4e - Visualisation Location 4: Summit by Suidhe Viewpoint off the B862 - Photomontage - Year 3 of construction

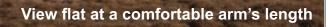
OS reference: Ground level: Direction of view: Distance to proposed Scheme:

244257 E 810363 N Camera: 448.4 m AOD 35° 5.48 km

Lens: Camera height: Date and time:

Sony ILCE-9 50mm (FE 50mm f/1.8) 1.5m AGL 26/02/2023 10:27

Horizontal field of view: Principal distance: Paper size: Correct printed image size:





Loch Kemp Storage

53.5° (planar projection) 812.5 mm 841 x 297 mm (half A1) 820 x 260 mm

asr

Drawing No. - 120019-D-EIA-V3A-4E-1.0.0 Date - 06.11.2023



Loch Kemp Storage Figure V3a-4f - Visualisation Location 4: Summit by Suidhe Viewpoint off the B862 - Photomontage - Year 1 post completion

OS reference: Ground level: Direction of view: Distance to proposed Scheme:

244257 E 810363 N Camera: 448.4 m AOD 35° 5.48 km

Lens: Camera height: Date and time:

Sony ILCE-9 50mm (FE 50mm f/1.8) 1.5m AGL 26/02/2023 10:27

Horizontal field of view: Principal distance: Paper size: Correct printed image size:





Loch Kemp Storage

53.5° (planar projection) 812.5 mm 841 x 297 mm (half A1) 820 x 260 mm

asr

Drawing No. - 120019-D-EIA-V3A-4F-1.0.0 Date - 06.11.2023



Loch Kemp Storage Figure V3a-4g - Visualisation Location 4: Summit by Suidhe Viewpoint off the B862 - Photomontage - Year 10 post completion

OS reference: Ground level: Direction of view: Distance to proposed Scheme:

244257 E 810363 N Camera: 448.4 m AOD 35° 5.48 km

Lens: Camera height: Date and time:

Sony ILCE-9 50mm (FE 50mm f/1.8) 1.5m AGL 26/02/2023 10:27

Horizontal field of view: Principal distance: Paper size: Correct printed image size:





Loch Kemp Storage

53.5° (planar projection) 812.5 mm 841 x 297 mm (half A1) 820 x 260 mm

asr

Drawing No. - 120019-D-EIA-V3A-4G-1.0.0 Date - 06.11.2023