

Figure: VL3a-5b Visualisation Location 5: - A82 South of Invermoriston - Baseline Photograph

Sony ILCE -9 50mm (FE 50mm f/1.8) 1.5m AGL 08/08/2023 14:56

Horizontal field of view: Principal distance: Paper size: Correct printed image size:

53.5° (planar projection) 812.5 mm 841 x 297 mm (half A1) 820 x 260 mm

HRI|Munro architecture

Loch Kemp Storage A STATERA COMPANY

Date - 15/11/23

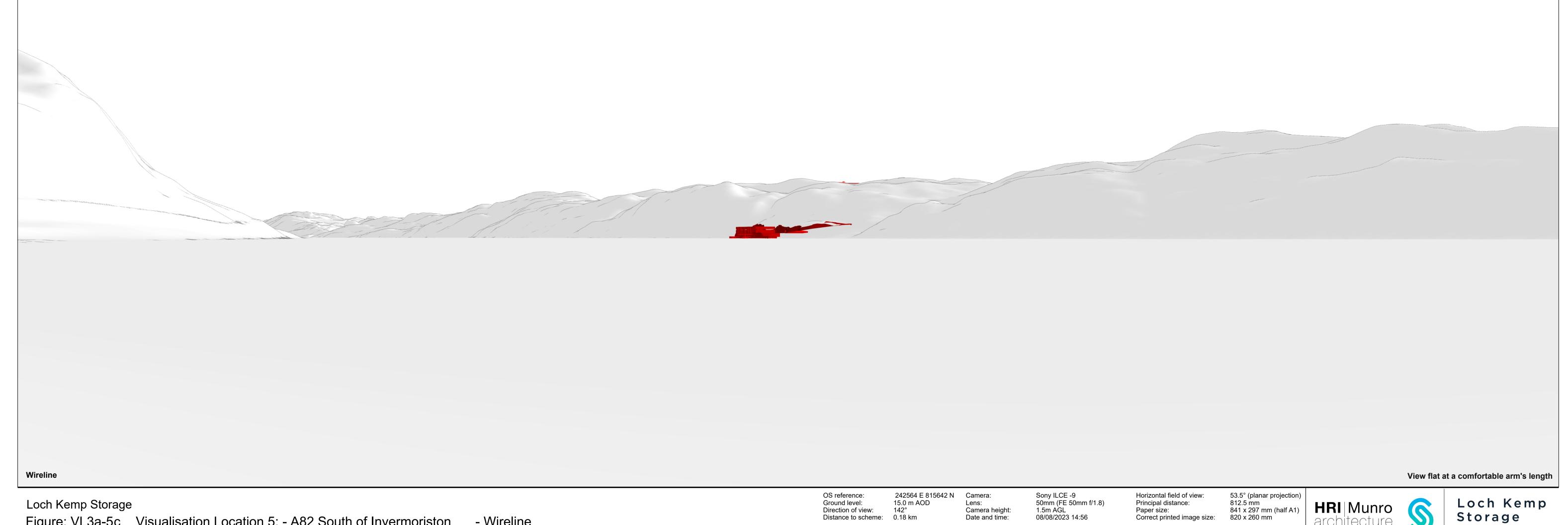


Figure: VL3a-5c Visualisation Location 5: - A82 South of Invermoriston

- Wireline

Sony ILCE -9 50mm (FE 50mm f/1.8) 1.5m AGL 08/08/2023 14:56

Paper size: Correct printed image size:

HRI | Munro architecture



Storage A STATERA COMPANY

Drawing No. - 120019-D-EIA-V3a-5c

Date - 15/11/23




Figure: VL3a-5d Visualisation Location 5: - A82 South of Invermoriston - Photomontage - Year 1 of construction

Sony ILCE -9 50mm (FE 50mm f/1.8) 1.5m AGL 08/08/2023 14:56

Horizontal field of view: Principal distance: Paper size: Correct printed image size:

53.5° (planar projection) 812.5 mm 841 x 297 mm (half A1) 820 x 260 mm

Date - 15/11/23

HRI|Munro architecture



Figure: VL3a-5e Visualisation Location 5: - A82 South of Invermoriston - Photomontage - Year 3 of construction

OS reference: 242564 E 815642 N Camera:
Ground level: 15.0 m AOD Lens:
Direction of view: 142° Camera h
Distance to scheme: 0.18 km Date and

Sony ILCE -9 50mm (FE 50mm f/1.8) 1.5m AGL 08/08/2023 14:56 Lens: Camera height: Date and time:

Horizontal field of view: Principal distance: Paper size: Correct printed image size:

53.5° (planar projection) 812.5 mm 841 x 297 mm (half A1) 820 x 260 mm

Date - 15/11/23






Figure: VL3a-5f Visualisation Location 5: - A82 South of Invermoriston - Photomontage - Year 1 post completion

Sony ILCE -9 50mm (FE 50mm f/1.8) 1.5m AGL 08/08/2023 14:56

Horizontal field of view: Principal distance: Paper size: Correct printed image size:

53.5° (planar projection) 812.5 mm 841 x 297 mm (half A1) 820 x 260 mm

Date - 15/11/23

HRI|Munro architecture




Figure: VL3a-5g Visualisation Location 5: - A82 South of Invermoriston - Photomontage - Year 10 post completion

OS reference: 242564 E 815642 N
Ground level: 15.0 m AOD
Direction of view: 142°
Distance to scheme: 0.18 km

Sony ILCE -9 50mm (FE 50mm f/1.8) 1.5m AGL 08/08/2023 14:56

Horizontal field of view: Principal distance: Paper size: Correct printed image size:

53.5° (planar projection) 812.5 mm 841 x 297 mm (half A1) 820 x 260 mm

Date - 15/11/23

HRI|Munro architecture